HARFORD ROAD BRIDGE REPLACEMENT



COMMUNITY MEETING -- AUGUST 29, 2018

PROJECT STATUS

PRE-CONSTRUCTION MEETING

• SEPTEMBER 6, 2018

PROJECT NOTICE TO PROCEED (contract start)

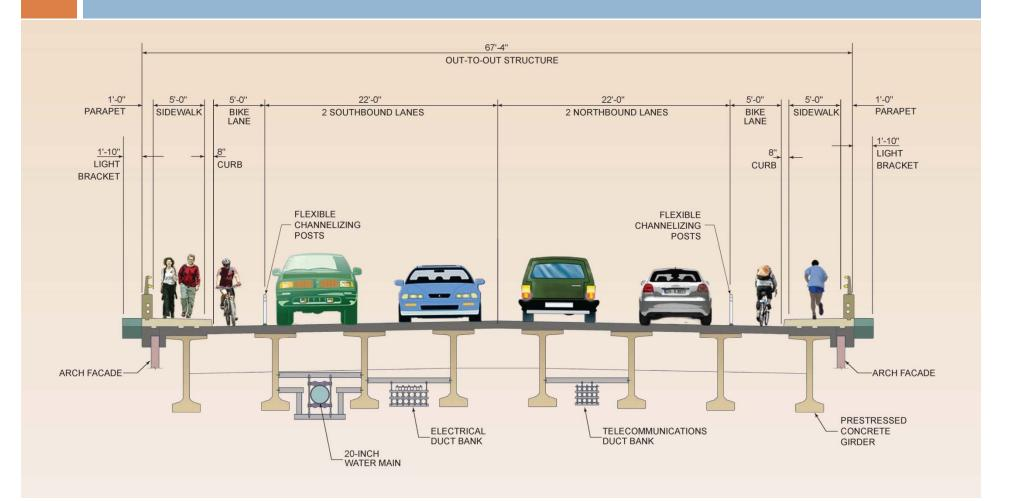
• OCTOBER 2018

BRIDGE CLOSURE

• Late Fall 2018



BIKE LANES







HERRING RUN PARK ACCESS

- HERRING RUN GREENWAY TRAIL WILL REMAIN OPEN THROUGHOUT CONSTRUCTION
 - (TEMPORARY DELAYS WILL BE NECESSARY)
- GATE AT TOP OF PARK ACCESS ROAD WILL BE CLOSED TO VEHICULAR TRAFFIC
 - PEDESTRIANS WILL STILL HAVE ACCESS
- PLAYGROUND EQUIPMENT IN HALL SPRINGS AREA
 WILL REMAIN IN PLACE DURING CONSTRUCTION, THIS IS THE RESPONSIBILITY OF BCRP



CONSTRUCTION STAGING



PROJECT AREA



LOCAL HIRING PROVISIONS

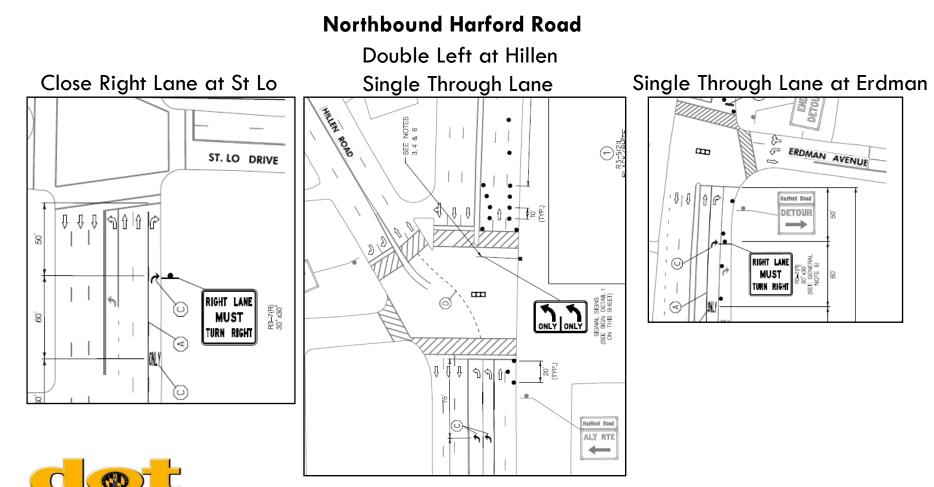
FEDERALLY FUNDED PROJECT DOES NOT ALLOW LOCAL HIRING PROVISIONS

CONTRACT ADHERES TO U.S. DEPARTMENT OF LABOR'S EXECUTIVE ORDER 11246 (AFFIRMATIVE ACTION TO ENSURE EQUAL EMPLOYMENT OPPORTUNITY)

CONTRACT INCLUDES ON-THE-JOB TRAINING FOR FIVE
 (5) PERSONS FOR 1,000 HOURS EACH



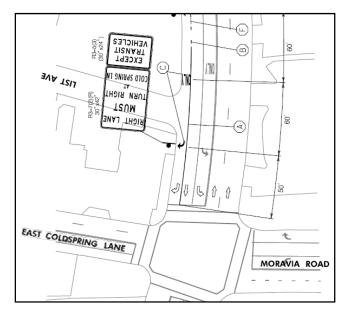
Overall Strategy: Informing Is Not Enough. Meter Traffic Prior To Closure



DEPARTMENT OF TRANSPORTATION

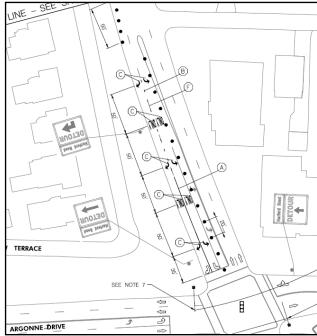
Overall Strategy: Informing Is Not Enough. Meter Traffic Prior To Closure Southbound Harford Road & Southbound Walther Avenue

Single Through Lane at Cold Spring/Moravia

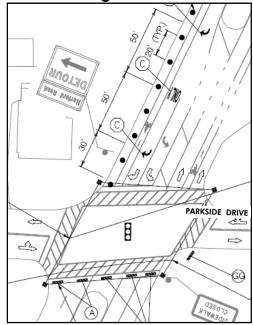




Single Lane Until North of Argonne One Left-Turn Lane, One Right-Turn Lane

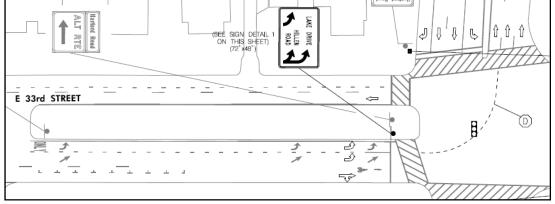


Walther at Parkside One Left-Turn Lane, One Right-Turn Lane

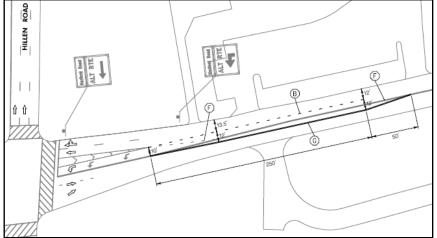


Changes Elsewhere

Double Left-Turn from 33rd Street to Hillen Street



Increase Left-Turn Lane Length on Cold Spring at Hillen





Cut-Through Traffic

- Can predict on regional level, hard to predict on local level
- Waze, Google Maps, etc., will likely dictate which routes get used the most
- Evening congestion on northbound Walther Avenue will likely decrease
- Toolkit for addressing cut-through traffic:











TEO Point Control

Department of Transportation-Safety Division will deploy two (2) Transportation Enforcement Officers (TEOs) per intersection for the Harford Road bridge project. From the start of the project, TEOs will be deployed for two (2) weeks at the identified intersections .

Deployment Days & Times

- Monday thru Friday
 - $\odot~$ 7:00AM to 9:00AM
 - 4:00PM to 6:00PM
- □ Intersections where TEOs will be deployed
 - Harford Rd & Argonne Drive
 - Harford Rd & Erdman Avenue



Contact Information

Follow us on Social Media

- <u>https://transportation.baltimorecity.gov/</u>
- @BmorecityDOT
- facebook.com/baltimoretransportation
- Jeffrey Fleming

Northeast Community Liaison Baltimore City Department of Transportation

Phone: 443-984-4095

Email: jeffrey.fleming@baltimorecity.gov

Nikia Mack

Community Liaison Coordinator

Baltimore City Department of Transportation

Phone: 443-984-4095

Email: nikia.mack@baltimorecity.gov